



THE WORLD NEEDS A GOOD HUB.

Strategically located on 2,000-plus acres along the Columbia River, the Port of Vancouver USA connects the dots of global commerce: from Asia, South merica and Europe to all of North America. Our specialties? Dry bulk, liquid bulk, eak bulk, project cargoes, automobiles and hundreds of acres of potential. Melding pioneering spirit of the Pacific Northwest with state-of-the-art maritime capabilities, this is a port where industries are born, businesses grow and trade flourishes.

WELCOME TO THE PORT OF VANCOUVER USA

THE PORT OF / *Possibility*



The Port of Vancouver USA is located in Vancouver, Washington and serves as the premier Pacific Rim gateway to the United States and Canada. The port's position at the crossroads of ocean-bound and river shipping lanes, interstate highways (I-5 and I-84) and Class 1 rail lines (BNSF Railway and Union Pacific Railroad) makes it the perfect port to serve clients with regional and global transportation needs.





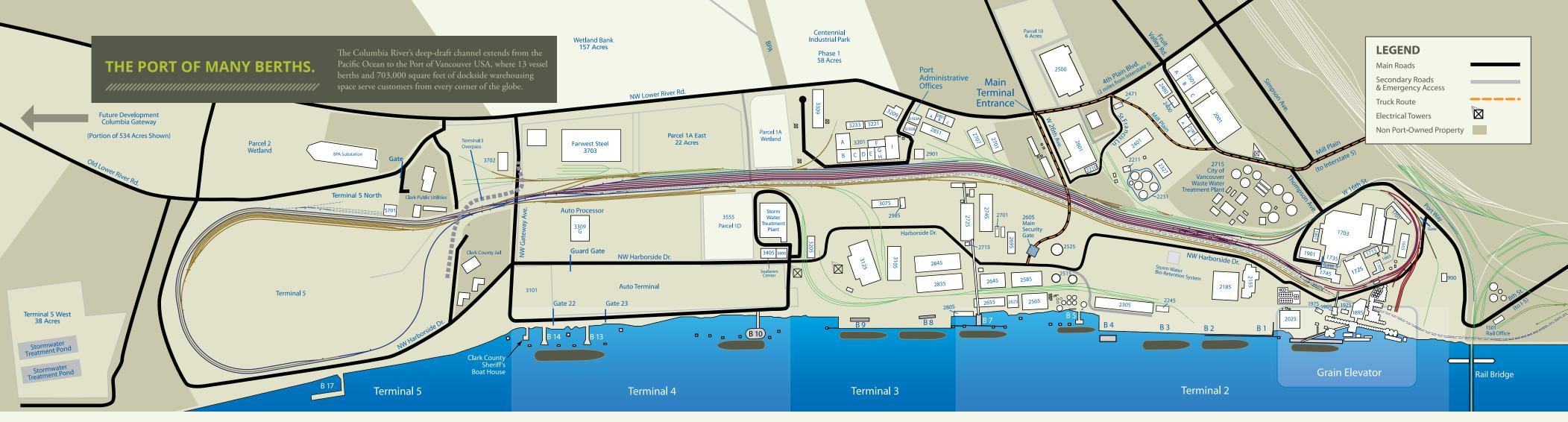
GEOGRAPHICALLY DESIRABLE

GLOBAL PARTNERS

Our convenient access to all major U.S. markets from Asia, Europe, South America and other points worldwide boosts efficiency and cost savings. In fact, shipments from Asia reach the U.S. in half the time via the Port of Vancouver versus through Gulf ports (14 vs. 30 days). Importing steel or wind turbines? Exporting wheat or pulp? We're ideally situated.

ONE PORT, MANY ROUTES





Berths #13 & #14

- Two T-shaped mooring docks
- 1,360 lineal feet with dolphins
- Dock height: 30 feet
- Berth depth: 38 feet C.R.D.* (typical)
- Upgraded electrical connections (shore power)

Berth #17

• Future layberth site

Berth #10

- 1,140-foot berthing arrangement floating auto dock 1,250 lineal feet (240' dock)
- Dock height: 15 feet
- Berth depth: 40 feet C.R.D.* (typical)

Handling Facilities:

- Auto processing facility: 40 acres
- Auto holding area: 41 acres
- General cargo backup area: 55 acres

Berths #8 & #9

- Dock height: 30 feet
- Berth depth: 40 feet C.R.D.* (typical)
- 750 pounds per square foot
- 1 x 72 metric ton mobile crane with 150 foot boom
- 2 x 140 metric ton mobile harbor crane

Storage Capacity:

- Open: 65 acres
- Covered: 358,000 square feet

Berth #7

- Dry bulk dock
- 800 lineal feet
- Dock height: 30 feet
- Berth depth: 43 feet C.R.D.* (typical)

Handling Facilities:

- 88,600 square feet covered bulk storage with telescoping conveyor loader with outboard reach of 60 feet
- Capable of direct transfer from rail to storage or ship

Berth #4

- RO/RO dock
- 285 lineal feet
- Dock height: 15 feet
- Berth depth: 43 feet C.R.D.* (typical)

Berth #5

- Liquid bulk dock
- 400 lineal feet with dolphins
- Dock height: 25 feet • Berth depth: 41 feet C.R.D.* (typical)

Handling Facilities:

Three electric mast-and-boom derricks



Berth #3

- 750 lineal feet
- Dock height: 30 feet
 - Berth depth: 43 feet C.R.D.* (typical)
 - 1,000 pounds per square foot
 - 1 x 53 metric ton multipurpose container crane
 - 2 x 140 metric ton mobile harbor cranes

Berths #1, #2, #3 & #4

Storage Capacity:

- Open: 40 acres
- Covered: 256,400 square feet

Berth #1

- 450 lineal feet
- Dock height: 30 feet
- Berth depth: 40 feet C.R.D.* (typical)
- 750 pounds per square foot
- 1 x 140 metric ton mobile harbor crane

Berth #2

- 550 lineal feet
- Dock height: 30 feet
- Berth depth: 43 feet C.R.D.* (typical)
- 1,000 pounds per square foot
- Bulk scrap metal load out berth

Grain Elevator

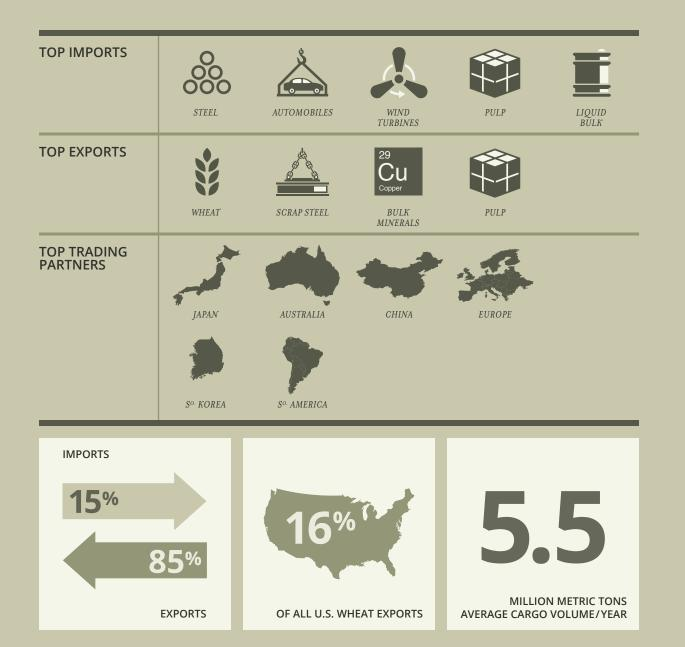
- 715 lineal feet with dolphins
- 965 lineal feet for barge
- Dock height: 34.5 feet
- Berth depth: 43 feet C.R.D.* (typical)

Handling Facilities:

- One electric, traveling, rotating, shiploading gantry spout, served by conveyor system
- Barge unloading berth
- One marine leg serving belt conveyor
- Total storage capacity of 5 million bushels

Vancouver Landing at Terminal #1

- Two-tier amphitheater and floating dock
- 390 lineal feet
- Top tier height: 30 feet
- Lower tier height: 15 feet
- Berth depth: 30 feet C.R.D.* (typical)
- Amphitheater seats over 500



is well equipped to accommodate a full range of cargoes. From wind energy, automobiles copper concentrates and petroleum products, the port handles more than five million



MARINE ADVANTAGES

BREAK BULK AND HEAVY LIFT SPECIALISTS

Port of Vancouver is one of the only ports in North America with offering customers double the lifting capacity and exceptional versatility. For break bulk and heavy lift cargo, we are the experts.

AT YOUR SERVICE

In addition to our facilities and equipment, the port is also dedicated create solutions with speed and efficiency.

OUR HEAVY-LIFT CAPABILITIES MAKE THE PORT A LEADER IN WIND ENERGY IMPORTS.

> PORT OF VANCOUVER IS THE LARGEST IMPORTER OF SUBARUS ON THE WEST COAST.



ACRES OF OPPORTUNITY

There's plenty of room to grow at Port of Vancouver USA. In addition to more than 800 acres of developed industrial and marine property, we also have more than 600 acres available for future development. Add to that over two million square feet of warehouse space and our investment in state-of-the-art transportation infrastructure, and you can see why more than 50 tenants have made their home at the port of possibility.



CENTENNIAL INDUSTRIAL PARK

Build your business in the fastest growing county in the state of Washington, and one of the most vibrant metro regions of the country. The port's Centennial Industrial Park currently has 58 shovel-ready acres for short- or long-term lease (or sale), with another 50 acres soon to follow.

COLUMBIA GATEWAY

Looking further into the future, our Columbia Gateway property offers more than 500 acres of potential.

RENDERING OF POSSIBLE DEVELOPMENT AT CENTENNIAL INDUSTRIAL PARK.



RIVER, ROAD AND RAIL

Quick, efficient access to multiple modes of transportation attracts many Port of Vancouver customers. The Columbia River connects to numerous Asia Pacific trade routes and is perfectly suited to both barges and deep-draft ships. Rail is provided by industry leaders BNSF Railway and Union Pacific Railroad, linking the port to the Midwest in the most fuel-efficient, environmentally friendly way possible. Key U.S. roadway systems run right through our backyard, including Interstate 5, the main north/south artery between Canada and Mexico, and Interstate 84, a major east/west freight corridor connecting Vancouver to the Midwest.

PORT INDUSTRIES

ALUMINUM EXTRUSION AUTO IMPORTING BREWING SUPPLIES BULK CARGO EXPORTING BULK FOOD DISTRIBUTION BULK LIQUID BULK LUMBER & METAL DISTRIBUTION ELECTRONICS RECYCLING GRAIN EXPORTING LEAD PRODUCTS METALS RECYCLING MALTING PLASTIC INJECTION MOLDING PLUMBING SUPPLIES SAND & GRAVEL STEEL DISTRIBUTION







SUSTAINABILITY

The port believes that sustainability and economic development go hand-in-hand. A strong, healthy environment is the sign of a strong, healthy economy. From preserving natural resources through the protection of air, land and water, to ensuring that environmental impact is kept to a minimum, the port makes sound ecological policy an integral part of all operations.

JOBS FOR THOUSANDS

Today, the port and its businesses account for roughly 2,300 direct jobs, and port activites support nearly 17,000 jobs in the community. Eighty percent of the employees who come to work at the port live in Clark County, and port activites generate \$1.6 billion annually in economic benefits to the region.

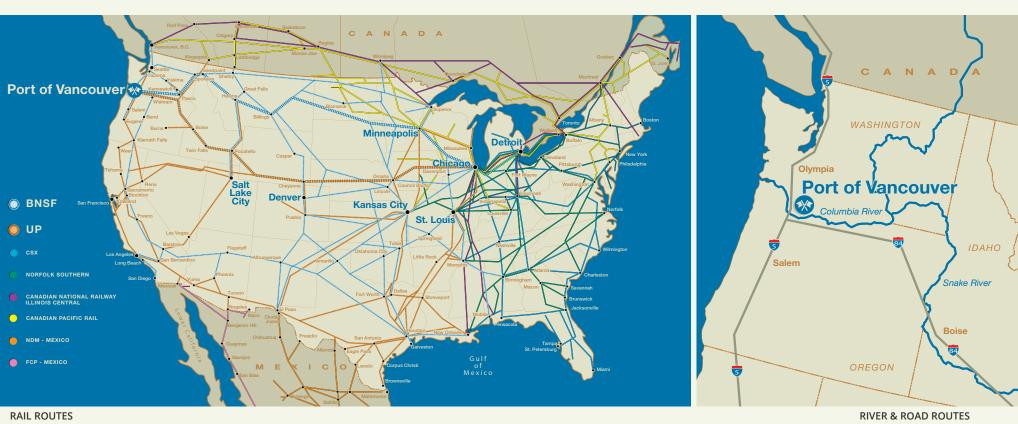
COMMUNITY CITIZEN

For more than 100 years, the Port of Vancouver USA has been a cornerstone of Clark County's economic vitality and a respected community leader. In addition to its role as an important source of regional jobs, the port also generates revenue that supports schools, roads and public services, and sponsors major infrastructure improvements. It's a responsibility the port is proud to accept in making Vancouver a place of unlimited opportunity.

BNSF Sar O UP NORFOLK SOUTHERN CANADIAN NATIONAL RAILWAY CANADIAN PACIFIC RAIL NDM - MEXICO FCP - MEXICO

RAIL ROUTES

Located in the northwestern corner of the U.S., the Port of Vancouver USA connects with the rest of the world through a versatile network of waterways, rail lines and interstate highways.



- Located at the end of the Columbia River's deep-draft channel. Current depth is 43 feet.
- A gateway to upriver barge ports on the Columbia-Snake River System.
- Home to dual rail carrier service: BNSF Railway and Union Pacific Railroad
- Connected to the national rail network with direct links to multiple significant rail corridors offering unlimited rail access. The port will have capacity to handle more than 160,000 rail cars annually by 2017.
- Two miles (3.3 km) from Interstate 5, the major north/south thoroughfare between Mexico and Canada.
- Three miles (5 km) from Washington State Highway 14 and 10 miles (16 km) from Interstate 84, principal east/west road systems.
- Less than 15 minutes from the Portland International Airport.

503.285.6091



3103 NW Lower River Road Vancouver, Washington 98660 Phone: 360.693.3611 Fax: 360.735.1565 503.289.8824

www.portvanusa.com info@portvanusa.com